#### Severe Weather Forecasting Demonstration Project (SWFDP) in RA II (Asia)

#### including

#### **SWFDP Regional Subproject in Southeast Asia**

DPFS Division, WMO Secretariat



#### WMO OMM

World Meteorological Organization Organisation météorologique mondiale

WEATHER CLIMATE WATER TEMPS CLIMAT EAU

## Vision

WM Congress provided vision on NWP strategy to improve severe weather forecasting and warning services in developing countries

"NMHSs in developing countries are able to implement and maintain reliable and effective routine forecasting and severe weather warning programmes through enhanced use of NWP products and delivery of timely and authoritative forecasts and early warnings, thereby contributing to reducing the risk of disasters from natural hazards."

Cg-15 (2007)



# **Realizing the Vision**

Collaboration between GDPFS Centres and involvement of Public Weather Services (PWS) and other Programs

Implement '<u>Cascading Forecasting Process'</u> through SWFDP (from Global to Regional to National)



## **SWFDP framework and guidance**

SWFDP is organized within the Commission for Basic Systems (CBS) and taken care of by a Project Steering Group (PSG) established by CBS at WMO

PSG has developed following two documents to detail overall project plan and provide guidelines for developing SWFDP Regional Subprojects

- SWFDP Overall Project Plan
- SWFDP Guidebook for Planning Regional Subprojects

(http://www.wmo.int/pages/prog/www/DPFS/Meetings/RAII-SeA-SWFDP-RSMT\_HaNoi2015/DocPlan\_000.html)



### SWFDP Implementation process Four Phases approach

#### Phase I: Overall Project Planning:

Establish regional partnerships including:

- Strong commitment by the participating Members (NMHSs) in a geographical area
- o Identification & commitment of the possible Global and Regional Centres
- the types of severe weather to focus on (starting with a few top hazards)
- Preparation of products by global and regional centres

#### Phase II: Regional Subproject Implementation Planning and Execution:

- Establishing Regional Subproject Management Teams (RSMT)
- Regional & National Implementation Plans (RSIPs & IPs)
- Start prototype demonstration focusing on short to medium-range forecasting and warning services (1-2 years)
- Capacity development through specialized training programmes on forecasting and service delivery
- Submission of Quarterly Progress Reports by the NMHSs (verification, feedback, tracking etc.)



### SWFDP Implementation process Four Phases approach

**Phase III:** Evaluation of the SWFDP Regional Subproject and broaden (return to I or II if necessary):

- Evaluation of the progress reports
- Tracking and analysis for further improvement
- More countries, more hazards
- Continuous evaluation, training and reporting

**Phase IV:** Regional Subproject Long-term Sustainability and Future Developments:

- Sustain operations and expand partnerships through continuous development, regular trainings and sharing knowledge
- Future capability and technology developments, and to foster broadening of activities in synergy with other WMO Programmes
- Responsibility of management to be taken by the concerned Regional Association



### SWFDP Regional Subprojects (ongoing)

- <u>SWFDP-Southern Africa</u> (Fully operational and sustained (Phase-IV))
  <u>16 countries;</u> RSMC Pretoria, RSMC-TC La Réunion
- SWFDDP-South Pacific Islands (in full demonstration (Phase-III))

9 Island States; RSMC Wellington, RSMC-TC Fiji

SWFDP-Eastern Africa (In full demonstration (Phase-III))

7 countries; RSMC Nairobi, RFSC Dar Es Salaam

- <u>SWFDP-Southeast Asia</u> (In demonstration phase since January 2016 (Phase-II))
  <u>5 countries</u>; RFSC Hanoi, RSMC-TC Tokyo, RSMC-TC New Delhi
- SWFDP-Bay of Bengal (ready for demonstration phase)

9 countries; RSMC New Delhi (including for TC)

SWFDP-Central Asia (in development (Phase-II))
 4 countries; RSMC Tashkent

Several WMO programmes (i.e. GDPFS, PWS, TCP, DRR, MMO, AgM, SP, ETR, CD, LDC, RP, and WWRP) and WMO Technical Commissions (i.e. CBS, CAgM, CHy, JCOMM, and CAS)

Contributing Global Centres include: UKMO, ECMWF, NOAA/NCEP, ABoM, CMA, KMA, JMA, IMD, RosHydromet, EUMETSAT Involving 48 developing countries (29 of which are

LDCs/SIDS)

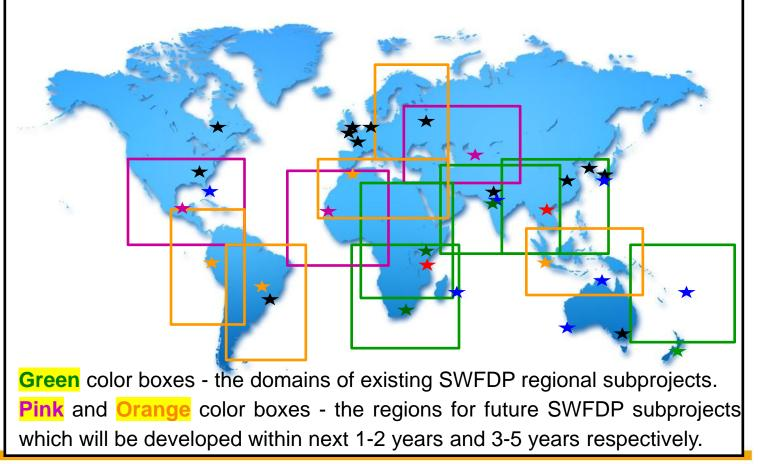


### SWFDP Regional Subprojects (ongoing subprojects and future directions)

#### SWFDP Strengths

- Cost effective;
- Simplicity;
- NMHSs need internet only;
- Highly operational focus;
- Capacity development with improved forecasts and lead-time of warnings

Depending upon the resources, the number of developing countries and LDCs to benefit from the SWFDP may grow to over 100 in next 5 years



#### Weather · Climate · Water

## **SWFDP Synergies**

SWFDP linkages are developed with various programmes and projects wherever appropriate

- Tropical Cyclones Programme
- SAT-Nowcasting
- HWR-Flash Flood Guidance Systems (FFGS)
- MMO-Coastal Inundation Forecast Demonstration Project (CIFDP)
- WWRP



## Capacity Development through SWFDP Training Programmes

Based on the regional and national needs, the following approach is followed for designing the SWFDP training programmes

- Two-week SWFDP training workshops for each region (such training workshops are held regularly and preferably rotated among the participating countries in a region)
- RSMC Training Desk (e.g. at RSMC Pretoria Training Desk for countries in Southern Africa)
- In-country training (e.g. for countries in Southwest Pacific)

WMO OMM

## Capacity Development through SWFDP Training Programmes

In addition

- ECMWF annual training for WMO Members
- DWD annual training on COSMO (aligned with SWFDP)
- Regional Training Centres (training programmes on forecasting aligned with the SWFDP)
- NOAA/NCEP Desks



## Capacity Development through SWFDP Training Programmes

- In 2014, 103 personnel (including forecasters, hydrologists, representatives of disaster management agencies and media) were trained in Southern Africa, Eastern Africa and Southeast Asia.
- In 2015, around 200 personnel (including forecasters, hydrologists, representatives of disaster management agencies and media) were trained in Southern Africa, South Pacific, Eastern Africa, Southeast Asia and Bay of Bengal.



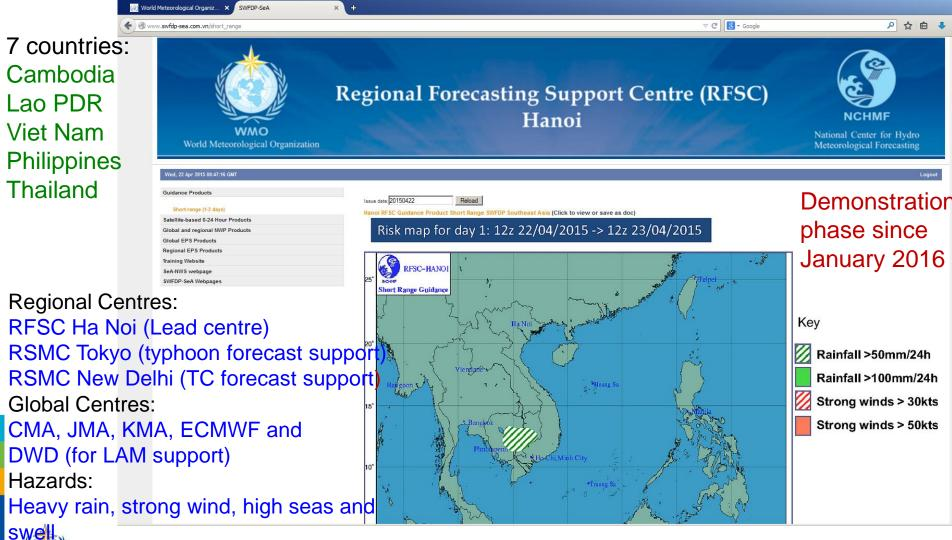
### **SWFDP Regional Subprojects**

## in RA II (Asia)



### **SWFDP – Southeast Asia**

#### (RFSC Ha Noi web portal since 2011)





MO OMM

## SWFDP- RA II Bay of Bengal

(development planning started in 2012, now ready to start demonstration)



Focus on: Heavy precipitation strong winds, thunderstorm, and associated hazards (e.g. flooding, landslides, storm surges, swell) Domain: 10° S, 35° N, 45° E and 110° E **Global Centres:** IMD, ECMWF, UKMO, NOAA/NCEP (NWP guidance material, satellite products) Regional Centres: RSMC New Delhi

9 Countries: Bangladesh, Bhutan, India, Maldives, Myanmar, Nepal, Pakistan, Sri Lanka & Thailand

Demonstration phase likely to start in 2017

(Funding from UN ESCAP through RIMES during 2012-2015)

### **SWFDP- RA II Central Asia**

Technical Planning Workshop held in Almaty, Kazakhstan on 25-27 April 2015

SWFDP Workshop on analysis and interpretation of NWP products, Moscow, Russia, 6-10 July 2015

#### **Focus**

Heavy Rain and associated hazards (e.g. flooding) Heavy Snow Strong winds Snow storms/blizzards Extreme temperatures Dry spells

#### Domain

29° N - 60° N 25° E - 90° E For Mountainous Region 36° N - 45° N 63° E - 82° E

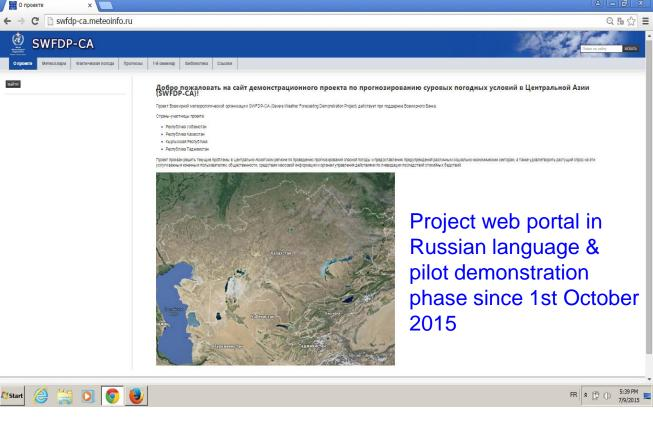
**Regional Centre** 

**RSMC** Tashkent

#### **Global Centres**

RosHydromet, ECMWF CMA JMA KMA Participating Countries

Kazakhstan, Kyrgyzstan, Tajikistan & Uzbekistan **MMO OMM** 



#### Funding: World Bank

### **SWFDP-Southeast Asia**

#### (Summary of Activities)

- Technical Planning Workshop on SWFDP development for Southeast Asia (Ha Noi, Viet Nam on 2-5 February, 2010)
- A meeting to develop a strategy for preparing a draft Regional Subproject Implementation Plan (RSIP) for Southeast Asia (Tokyo, Japan,17-18 September, 2010)
- The project website (RFSC Ha Noi web portal) was also developed in 2011
- First meeting of Regional Subproject Management Team (RSMT) for SWFDP-Southeast Asia (Ha Noi, Viet Nam, 10-13 October, 2011)
- Second meeting of Regional Subproject Management Team (RSMT) for SWFDP-Southeast Asia (Ha Noi, Viet Nam, 11-14 August 2015)
- Demonstration phase since 1 January 2016



### **SWFDP-Southeast Asia**

#### (Training Activities)

- First two-week SWFDP-Southeast Asia Training Workshop on Severe Weather Forecasting (GDPFS) and Warning Services (PWS) (Hong Kong, China, 4-15 July, 2011)
- Second two-week SWFDP-Southeast Asia Training Workshop on Severe Weather Forecasting (GDPFS) and Warning Services (PWS) (Macao, China, 8-19 April, 2013)
- Third two-week SWFDP-Southeast Asia Training Workshop on Severe Weather Forecasting (GDPFS) and Warning Services (PWS) (Quezon City, Philippines, 2-13 June 2014)
- Fourth two-week SWFDP-Southeast Asia Training Workshop on Severe Weather Forecasting (GDPFS) and Warning Services (PWS) (Bangkok, Thailand, 14-25 September 2015)

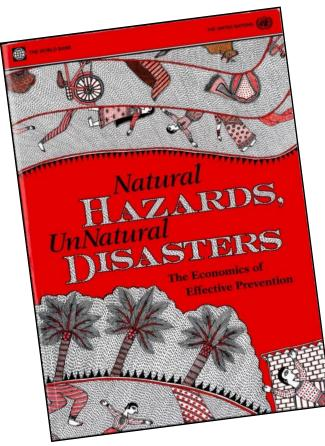


### **SWFDP and FFGS**

As flash flood is a derived hazard occurred due to heavy rainfall at local level

- Twinning of SWFDP-Southern Africa with SARFFGS since 2014
- Simultaneous development of SWFDP-Central Asia and CARFFGS since 2015
- Twinning of SWFDP-Bay of Bengal and FFGS in South Asia (in planning)
- Twinning of SWFDP-Southeast Asia and MRCFFGS (in planning)





# Thank you!

#### "Spending on improving weather forecasting and sharing data have high returns."

Natural Hazards UnNatural Disasters – The Economics of Effective Preveniton, WB, UN (2011)

#### **DPFS** Division, WDS

Abdoulaye Harou, Chief , DPFS Division (aharou@wmo.int) Alice Soares, Scientific Officer (asoares@wmo.int) Ata Hussain, Project Coordination Officer (ahussain@wmo.int) Pascale Gomez, Senior Secretary (pgomez@wmo.int)

